

**GEOVISION WEBINAR** 

# Create compelling web experiences using your GIS content

Sarika Padakanti & Siva Reddy





# ArcGIS on Web



#### **ArcGIS Online & ArcGIS Enterprise**



## Arc**GIS** Online



#### What is ArcGIS Online?

Part of the Esri Geospatial Cloud, software-as-a-service (SaaS). ArcGIS Online can be used anytime, anywhere. Your maps scale so hundreds or even millions of people can interact with them at the same time.

#### What is ArcGIS Enterprise?

ArcGIS Enterprise gives you the secure, enterprise-ready platform you can trust. It is the foundational software system for GIS, powering mapping and visualization, analytics, and data management. It is the backbone for running the Esri suite of applications and your own custom applications.







## Multiple ArcGIS Applications



ArcGIS Apps get the job done through their sheer focus, geographic awareness, and readiness to work. If none of these meet your specific needs, we have tools that users can take advantage of to build their own apps using:

- Apps for the Field
  - Optimize efficiency in field activities with the power of location intelligence
- Apps for the Office
  - Visualize your data in a geographic context and gain location-based insights
- Apps for the Community
  - Whether you need to reach the public at large or stakeholders, powerful ArcGIS Apps for the Community let you do this and more.
- ArcGIS Configurable App Builders
  - Build your own apps, no coding required





Apps for field	Apps for the office	Apps for the community	Configurable App Builders
<ol> <li>ArcGIS Collector</li> <li>ArcGIS Navigator</li> <li>ArcGIS QuickCapture</li> <li>ArcGIS Survey123</li> <li>ArcGIS Tracker</li> <li>ArcGIS Workforce</li> <li>ArcGIS Indoors</li> <li>Operations Dashboard</li> <li>Explorer for ArcGIS</li> </ol>	<ol> <li>ArcGIS Business Analyst</li> <li>ArcGIS Indoors</li> <li>ArcGIS Insights</li> <li>ArcGIS Maps for Office</li> <li>ArcGIS Maps for         SharePoint</li> <li>ArcGIS Workflow Manager</li> <li>Map Viewer</li> <li>Scene Viewer</li> <li>GeoPlanner for ArcGIS</li> <li>Drone2Map for ArcGIS</li> <li>ArcGIS Maps for Adobe         Creative Cloud</li> <li>Esri CityEngine</li> <li>ArcGIS Community Analyst</li> <li>ArcGIS Maps for Power BI</li> <li>ArcGIS Desktop</li> <li>ArcGIS Pro</li> </ol>	<ol> <li>Esri Story Maps</li> <li>ArcGIS Open Data</li> <li>Configurable Apps</li> <li>Quick Report Template</li> <li>Crowdsource Reporter</li> <li>Crowdsource Manager</li> <li>Crowdsource Polling</li> <li>Photo Survey</li> <li>ArcGIS Hub</li> </ol>	<ol> <li>ArcGIS App Studio</li> <li>ArcGIS AppStudio         Developer Edition</li> <li>ArcGIS Experience Builder         <ul> <li>ArcGIS Experience Builder</li> <li>Developer Edition</li> </ul> </li> <li>ArcGIS Web AppBuilder</li> <li>ArcGIS Web         <ul> <li>AppBuilder(Developer Edition)</li> </ul> </li> </ol>

## Webinar Overview

- Topics:
  - ✓ Next Generation Map Making tool
  - ✓ Introduction to ArcGIS Experience Builder
  - ✓ Create unique web experiences using flexible layouts
  - ✓ Interact with 2D and 3D data
- Discussions and Software Demonstration







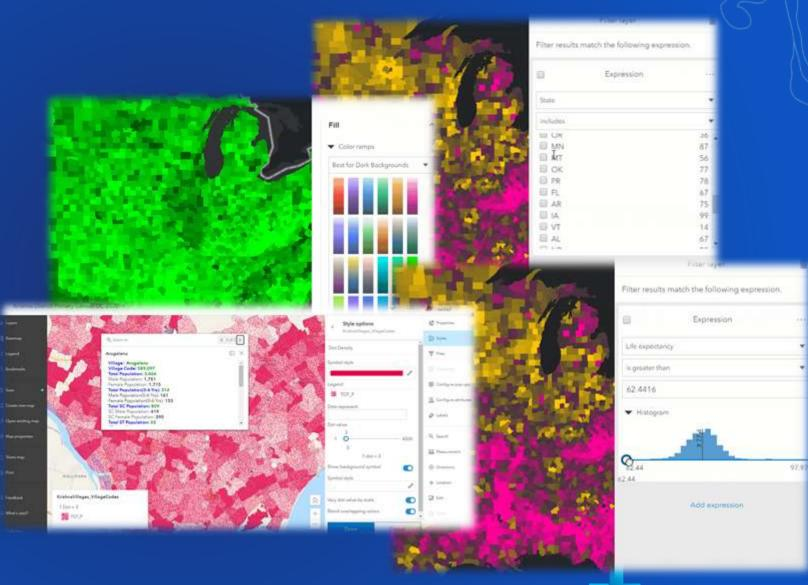
# Map Viewer



## Map Viewer



- Next Generation Map Viewer
  - Logical flow from left to right when authoring a map.
  - New look and layout
  - Provides more fast, flexible and immediate symbology and filter changes.
  - New tools with smart mapping.
  - Compelling popups.
  - More printing layouts





Map Viewer installs on top of ArcGIS Enterprise 10.8.1.



# Demo 1







# ArcGIS Experience Builder






ArcGIS Experience Builder empowers your quickly transform your data into compelling web apps and pages.

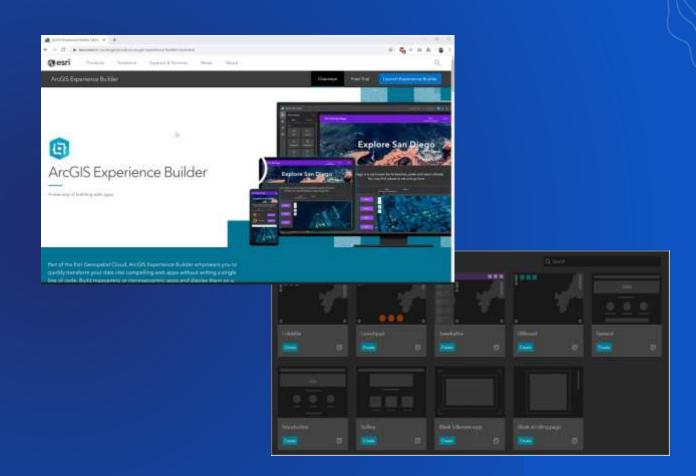
- Get Started with templates and widgets, with customizable layout and design.
- Build own templates without coding



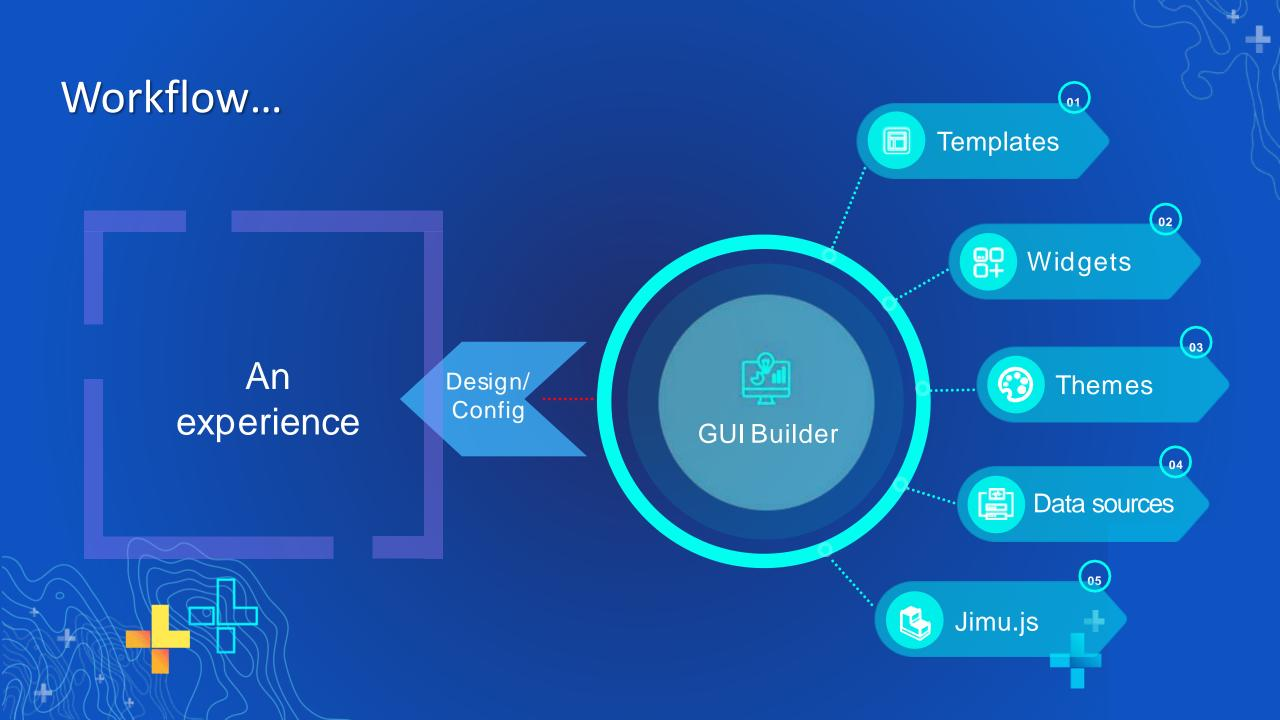


# Key features of ArcGIS Experience Builder:

- Create flexible web apps and Pages
- Integrate 2D and 3D data
- Build device responsive applications
- Configure out-of-the-box templates and widgets
- Customize widgets and templates to your needs








# Comparison Experience Vs WebApp Builder

Experience Builder	Web App Builder
Flexible layouts – Map Centric, Non-Map Centric, Fixed, Scrolling, Single or multi-Page	Map Centric , Fixed Screen, Single Page
Mobile-first design	Mobile friendly
Integrates both 3D and 2D content	2D and 3D Separate Applications
Action triggers	Action triggers limited to some widgets
Widgets Yet to come in future releases	70+ Widgets



# Demo 2





# Licensing

- By default, members of your organization have access to a beta version of the next generation of Map Viewer.
- As part of Essential App Bundle
  - Must have Creator or GIS Professional user type to create experiences
- Through an ArcGIS Developer Subscription
  - Allows users to access and deploy customized widgets







	Map Viewer	Web App Builder	Experience Builder	ArcGIS Hub	StoryMaps
License Requirement	Included with Enterprise License	Included with Enterprise License	Included with Enterprise License	Open data included with ArcGIS Enterprise and AGOL. Initiative(Community Engagement) needs AGOL subscription and community engagement licenses	Included with Enterprise License
Map Centric	Yes	Yes	Hybrid	Hybrid	Hybrid
Configure Dashboards within App Builder			Yes		
Configure Mobile Apps			Yes	Yes	
Design Form Centric Applications			Yes	Yes	
Mobile Adaptiveness		Yes	Yes		Yes
Multipage Apps			Yes	Yes	Yes
Themes, Templates & Layouts		Yes	Yes	Yes	Yes
Customization/SDK		Yes	Yes		
Integrated 2D & 3D			Yes	Yes	Yes
Current JavaScript Version	4.X	• <b>2D</b> - 3.34, <b>3D</b> - 4.17	4.X		
Key Highlights	<ul> <li>Dot Density</li> <li>Bivariate Symbology</li> </ul>	<ul> <li>Create HTML/JavaScript apps that run on any device.</li> <li>Build the apps you need using ready-to-use widgets.</li> </ul>	<ul> <li>Build single and multipage apps</li> <li>Interact with 2D and 3D content in one app</li> </ul>	<ul> <li>Build a catalog of searchable content</li> <li>Engage with the Community</li> </ul>	<ul><li>Express maps</li><li>One-click themes</li><li>Social sharing</li></ul>



#### **Upcoming Webinars**



#### **Maritime Charting using ArcGIS**

Nov 26, 2020 | 11 am IST onwards

**Register** - https://go.esri.in/arcgis-maritime



# FOR EMERGENCY RESPONSE

Achieve Rapid, Actionable Decisions in Disaster Assessment & Response Scenarios



Nov 26, 2020 | 02.30 pm IST onwards

#### Register -

https://register.gotowebinar.com/register/1854 94619472780043



## Join GeoNet Community - Connect, Collaborate and Share experiences

Community of customers, partners, Esri staff, and other GIS and geospatial professionals <a href="https://community.esri.com/">https://community.esri.com/</a>



Community

All Communities

ArcGIS Ideas

Community Basics







Welcome to the new GeoNet Community! Learn more about getting started.

Learn More



# GeoNet, The Esri Community

A global community of Esri users where you can find solutions, share ideas, and collaborate to solve problems with GIS.

821 Members Online

183K Posts

34.9K Solutions





To know more, visit us at: <a href="https://www.esri.in">www.esri.in</a>

Or, write to us at: <a href="mailto:info@esri.in">info@esri.in</a>



